

## : 99672 40893 Jars Education

Shop no. 2,3,4 hendre pada Badlapur west thane

**STD 10 Social Studies** Time: 45 Minute

Total Marks: 25

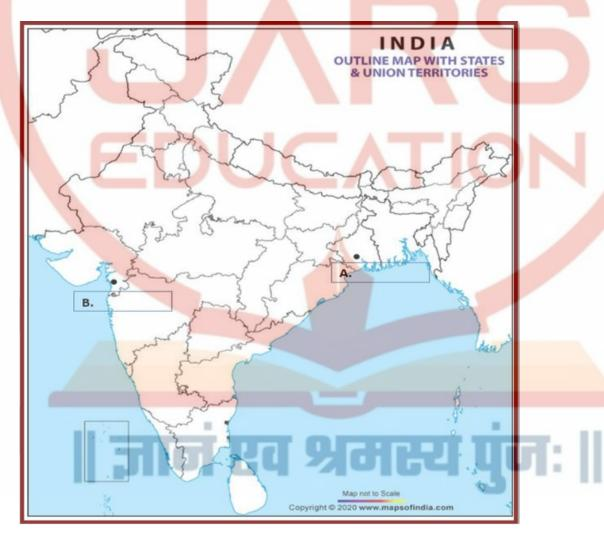
**Chapter Based Test** 

**SECTION - F** 

MAP SKILL BASED QUESTION

[2]

- Two places A and B have been marked on the given outline map of India. Identify them and write their correct names on the lines drawn near them.
  - i. Indian National congress session at this place in 1920.
  - ii. The place where Mahatma Gandhi broke the salt law.



MAP SKILL BASED QUESTION

[3]

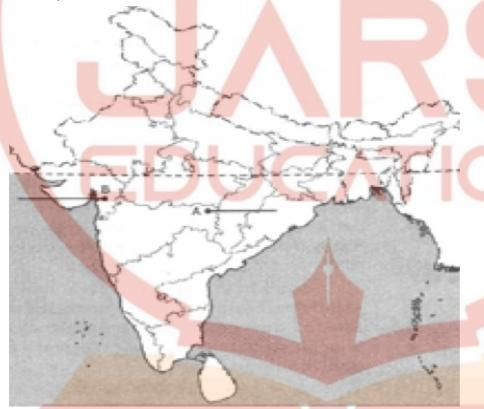
- 2. On the same outline map of India locate and label any 3 of the following with suitable symbols.
  - i. A Coal mine in Tamil Nādu

- ii. A dam built on river Chenab in India
- iii. A largest natural major seaport located at Andhra Pradesh
- iv. Noida software technology park

## \* Map Skill Based Question

[20]

- 3. (a) Two places A and B have been marked on the given outline map of India. Identify them and write their correct names on the lines drawn near them.
  - (A) The place where Indian National Congress session was held in December 1920.
  - (B) The place where Salt Law was broken by Mahatma Gandhi.
  - (b) On the same outline map of India, locate and label any three of the following with suitable Symbols:
  - (i) Paradwip-Major Seaport
  - (ii) Noida-Software Technology Park
  - (iii) Salem-Iron and Steel industry
  - (iv) Kalpakkam-Nuclear Power Plant

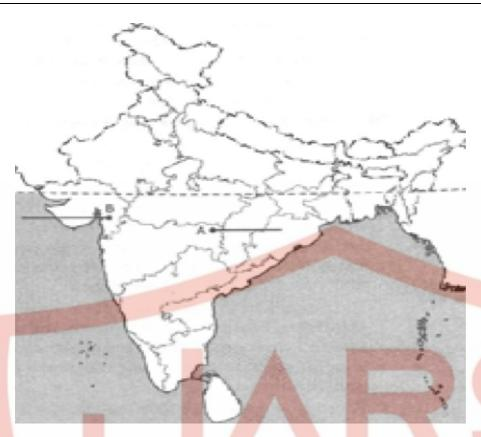


- 4. (a) Two places (A) and (B) have been marked on the given outline map of India. Identify them and write their correct Name on the line drawn near them.
  - (A) A place marked by a where the satyagraha movement of former took place.
  - (B) The place where Indian congress session was held in 1927.
  - (b) On the same outline map of India locate and label any three of the following with suitable symbol.
  - (i) Ramagundan-Thermal power plant
  - (ii) Tarapur-Atomic power plant
  - (iii) Indore-Cotton textile Industry center
  - (iv) Bhilai-Iron and steel plant



- 5. (a) Two places A and B have been marked on the given outline map of India. Identify them and write their correct names on the lines drawn near them.
  - (A) The place where Indian National Congress session was held in December 1920.
  - (B) The place where Salt Law was broken by Mahatma Gandhi.
  - (b) On the same outline map of India, locate and label any three of the following with suitable Symbols:
  - (i) Paradwip-Major Seaport
  - (ii) Noida-Software Technology Park
  - (iii) Salem-Iron and Steel industry
  - (iv) Kalpakkam-Nuclear Power Plant





- 6. (a) Two features 'A' and 'B' are marked on the given political outline map of India.

  Identify these features with the help of the following information and write their correct names on the lines marked near them.
  - (I) The place where the council elections were not boycotted in early 1921.
  - (II) The place where Gandhiji organised Satyagraha in favour of cotton mill workers.
  - (b) Locate and label any 3 of the following with appropriate symbols on the same given political outline map of India:
  - (i) An International Airport in Mumbai
  - (ii) Software Technology Park of West Bengal
  - (iii) Tehri Dam
  - (iv) Kaiga Nuclear Power Plant

